

Second Annual Report

Directory


Country	Netherlands Antilles
Agency or institution	Dept. of Environment, Ministry of Public
responsible for preparing this	Health and Social Development
Name of the person in charge of	Paul Hoetjes
this form	
Address	Schouwburgweg 26
P.O. Box	
Telephone(s)	+(5999) 466-9307
Fax	+(5999) 461-0254
E-mail	paul@mina.vomil.an
Website	http://mina.vomil.an

Others who participated in the preparation of this form

Name	Affiliation	Contributio n/Topic	Telepho ne	E-mail
Gerard van Buurt	Agriculture and Fisheries Service, Curaçao	Longline fisheries data	(5999) 7370288	gvanbuurt@gmail.com
Andres Caballero	St. Maarten Marine Park Manager	Nesting data St. Maarten	(5995) 420267	naturesxm@megatropic.com
Nicole Esteban	St. Eustatius National Parks Manager	Survey data St. Eustatius	(5993) 182884	stenapa@goldenrocknet.com
Mabel Nava	Sea Turtle Conservation Bonaire (STCB)	Survey data Bonaire	(5997) 900433	stcb@bonaireturtles.org

Focal Point

Institution:	Dept. of Environment, Ministry of Public Health and Social Development
Name:	Paul Hoetjes
Signature:	
Date:	30/05/2006



1. Biological Information


1.1. Species present

Charina	Pacific Ocean	Atlantic Ocean	Caribbean Sea
Species	Phase(s)	Phase(s)	Phase(s)
Lepidochelys olivacea			M?
Lepidochelys kempii			
Dermochelys coriacea			R
Eretmochelys imbricata			R,F
Chelonia mydas			R,F
Caretta caretta			R,F

Phases: R = Reproduction; F = Foraging; M = Migration; D = Phase Unknown

1.2. Important sites for sea turtle conservation

		Species		Geographic Location	Area (km or hectares, if	Protection	
	Name of Site	(s)	Season	(Lat/Long)	applicable)	Category	Observations*
Nesting Site	Klein Bonaire	Ei, Cm, Cc	April- Nov	12' 09"/68' 18"	2 km	Full	Part of the Bonaire National Marine Park. Complete protection of sea turtles, restricted access
	Bonaire, various beaches	Cc, Cm, Ei, Dc	April- Nov	12'00"-12'19"/ 68'12"-68'25"	1 km	Full	Part of the Bonaire National Marine Park. Complete protection of sea turtles
	Zeelandia Beach, St. Eustatius	Dc	April- Nov	17' 30" 380/ 62' 58" 853	1.5 km	Full	Part of Statia Marine Park to HWL. Beach protected, sand mining and driving prohibited
	St. Maarten various beaches	Dc, Ei	April- Nov	18'01"-18'02"/ 63'00"-63' 08"	2 km	Full	Island wide legal protection
	Klein Curaçao	Ei, Cm	April- Nov	11° 59' 30"N / 68°38' 30"W	1 km	semi	Island wide legal protection, but there is insufficient control and there may be occasional illegal catch in this remote area.
	Shete Boka, Curaçao	Cc, Ei, Cm	April- Nov	12' 22"/69' 07"	500 m	Full	Protected Area, restricted access, no sand mining
Foraging Site	Lac Bay, Bonaire	Cm, Ei	all year	12' 06"/68' 14"	appr. 600 ha	full	protected area, complete protection of sea turtles
	Bonaire National Marine Park	Cm, Ei	all year	12'00"-12'19"/ 68'12"-68'25"	2600 ha	full	Protected area, complete protection of sea turtles




Klein Curaçao	Ei	all year	11° 59' 30"N / 68°38' 30"W		semi	Island wide legal protection, but there is insufficient control and there may be occasional illegal catch in this remote area.
Awa di Oostpunt, Curacao	Cm	all year	12' 01"/68' 44"	28 ha	full	In addition to island wide legal protection, this is private property with restricted access.
Ascension Bay, Curação	Cm	all year	12' 16"/69' 04"	2.5 ha	semi	Island wide legal protection, but there is insufficient control and occasional illegal catch in this remote area
Boka Bartol, Curaçao	Cm	all year	12° 20' 06"N / 69°03' 30"W		full	In addition to island wide legal protection, this is private property with restricted access.
St. Joris Bay, Curação	Cm	all year	12° 07' 30"N / 68°49' 0"W		semi	Island wide legal protection, but there is insufficient control and possibly occasional illegal catch in this area
St. Maarten Marine Park	Cm, Ei	all year	18'01"-18'02"/ 63'00"-63' 08"	N.A.	Full	Island wide legal protection
St. Eustatius Marine Park	Ei, Cm	all year	17'28"-17'32"/ 62'56"-63'00"	N.A.	Full	Protected area, complete protection of sea turtles



Summary of relevant information regarding the population status

Name of Site	Description/justification
Klein Bonaire	Major nesting area of Bonaire, around 50-75 nest/year, two thirds by <i>Eretmochelys imbricata</i> , the rest by <i>Caretta caretta</i> and <i>Chelonia mydas</i> together. (2005: 29 <i>E. imbricata</i> nests; 14 <i>C.caretta</i> nests, no <i>C. mydas</i> nests)
Bonaire, various beaches	A small number of nests are still found on the beaches of the main island (9 reported in 2004; 17 in 2005: 12 <i>C. mydas</i> , 5 <i>C. caretta</i>) to prevent the complete disappearance of nesting on the main island these sites are important to protect.
Lac Bay, Bonaire	Major foraging area for <i>Chelonia mydas</i> in Bonaire, extensive sea grass beds. See also Bonaire National Marine Park, below.
Bonaire National Marine Park	The Bonaire National Marine Park, inlcuding Klein Bonaire and Lac Bay, is a foraging area for <i>Eretmochelys imbricata</i> and <i>Chelonia mydas</i> . During the nesting season it is also the resting place for nesting or mating turtles in between nests. From preliminary survey data Robert van Dam doing research for the STCB, estimates that Bonaire is home to a foraging population of about 100-300 immature <i>Eretmochelys imbricata</i> and some 300-500 immature <i>Chelonia mydas</i> .
Zeelandia Beach, St. Eustatius	The main sea turtle nesting beach of the island, about 10-15 nests annually, most by <i>Dermochelys coriacea</i> , a few also by <i>Eretmochelys imbricata</i> and <i>Chelonia mydas</i> . In 2005: 11 <i>D. coriacea</i> nests, 15 <i>C. mydas</i> , and 2 <i>E. imbricata</i> nests. 3 of the <i>C. mydas</i> and 1 <i>E. imbricata</i> nest were on other adjacent beaches.
St. Eustatius Marine Park	The St. Eustatius Marine Park inlcudes well developed reefs that are most likely important foraging area for <i>Eretmochelys imbricata</i>
St. Maarten, various beaches	Notwithstanding extensive coastal development there are still a few remaining nesting beaches in St. Maarten, which, as the last nesting beaches, need extra protection; these beaches are: Guana Bay: Lat. 18' 01" 900, Long. 63' 01" 200 Dawn Beach: Lat. 18' 01" 900, Long. 63' 00" 800 Gibbs Bay: Lat. 18' 02" 500, Long. 63' 01" 175 Mullet Bay: Lat. 18' 02"750, Long. 63' 07" 800
St. Maarten Marine Park	The St. Maarten Marine Park includes large expanses of sea grass and is most likely an important foraging site for Chelonia mydas and on the reef areas for <i>Eretmochelys imbricata</i> . No data on numbers of turtles are available, however.
Shete Boka, Curaçao	Major nesting area of Curaçao. In 1993, 9 nest were documented, no subsequent data are available for the area.
Eastpoint Bay, St. Joris Bay, Ascension Bay and Boka Bartol, Curacao	All these bays have extensive sea grass beds, and are important <i>Chelonia mydas</i> foraging areas in Curaçao, with turtles always visible. No data on numbers are unavailable.
Klein Curação	A small satellite island of Curaçao, which is an important nesting area for Curaçao for <i>Eretmochelys imbricata</i> and <i>Chelonia myda</i> , and feeding area <i>Eretmochelys imbricata</i> (Debrot et al in press).



2. Information regarding the use derived from sea turtles


	Types of use	Specie	Products	Ocean Basin	Ori	gin*	Estimated annual quantity	Information source	Actions
					L	Ι			
Consumptive							5-10		outreach
Use	Domestic	Cm	meat	Caribbean		Ι	individuals	anecdotal	campaign
Non-									
consumptive	Tourism	Cm, Ei		Caribbean	L				

^{*} L = legal, I = illegal

3. Main threats

3.1 Habitat and other threats

Threats	Specie(s) Affected	Size of Impact	Geographic Region(s) Affected	Information Source	Actions
sand mining	Cc, Cm, Dc, Ei	NA	Caribbean	Report from Bonaire national Marine Park	outreach campaign; negotiations with island government
sand mining	Dc, Cm	NA	Caribbean	Report from St. Eustatius National Parks	outreach campaign
Beach driving	Dc, Cm	NA	Caribbean	Report from St. Eustatius National Parks	outreach campaign
Marine pollution from improperly managed landfill	Dc, Cm	NA	Caribbean	Report from St. Eustatius National Parks	urge island government to improve landfill management
Lack of specific island level legislation	Cc, Cm, Dc, Ei	NA	Caribbean	Reports from Bonaire and St. Eustatius National Parks	assist island gov'ts with the drafting of legislation




3.2 Capture (Intentional/incidental)

Threats	Specie(s) Affected	Size of Impact	Geographic Region(s) Affected	Information Source	Actions
Illegal/incidental	Cm	5-10	Caribbean	Report from Sea	outreach
capture using		individuals/yr		Turtle Conservation	campaign
beach seines,				Bonaire, and	
Bonaire and				anecdotal from	
Curaçao				Curaçao	
incidental capture	Dc	3 individuals	Caribbean	Pers. comm.	
on commercial		in 2004. No		Agriculture and	
swordfish		data from		Fisheries Service	
longlines		2005		(LVV) Curaçao	

4. Legal Framework


4.1. International instruments

Treaty, Convention, Agreements, Memorandum of Understanding	Year signed and/or ratification
Specially Protected Areas and Wildlife (SPAW) Protocol of the	ratified 1999
Cartagena Convention	
Inter-American Convention for the protection of Sea Turtles	ratified 2001
(IAC)	
Convention on Migratory Species (CMS)	ratified 1983
Convention on Biological Diversity (CBD)	ratified 1999
Convention on the International Trade of Endangered Species	ratified 1999
(CITES)	



4.2. National legislation

Type and name of legal instrument (No.)	Description (Range of application)	Sanction(s) Imposed
National Nature Conservation Ordinance (PB1998/49) and changed as per PB2001/41	Prohibits catch, trade, and possession, of all sea turtles and their products, as well as disturbance of sea turtles or their nests in the Netherlands Antilles. Supercedes island ordinances	maximum fine of \$550,000 or 4 years imprisonment
National Fishery Ordinance (PB1991/74) and Decree (PB1992/108)	prohibits fishing for sea turtles in the Exclusive Fishery Zone of the Netherlands Antilles	maximum fine of \$280,000 or 3 months imprisonment
Island Marine Environment Ordinance of Bonaire (AB2001/13)	Prohibits catch, trade, and possession, of all sea turtles and their products, as well as disturbance of sea turtles or their nests on the island of Bonaire	maximum fine of \$2700
Island Marine Environment Ordinance of St. Eustatius (AB1996/3).	Sets maximum allowable catch of 2 sea turtles per person (Note: this is now superceded by the National Nature Ordinance), and prohibits catch of female sea turtles during the nesting season of Apr 1- Nov 30, on the island St. Eustatius.	maximum fine of \$2700 or 1 month imprisonment
Island Marine Environment Ordinances of Saba (AB1987/10)	Same as above, but for the island of Saba	maximum fine of \$2700
Island Fishery Ordinance of Saba (1996)	Prohibits all fishing for sea turtles in the territorial waters of Saba.	maximum of 1 month imprisonment
Reef Management Ordinance of Curação AB1998/8, and Island Decree AB1998/8	prohibits catch, trade, possession, of all sea turtles and their products, and disturbance of sea turtles or their nests	maximum fine of \$2700
Island nature conservation ordinance of St. Maarten, AB2003/25	prohibits catch and possession of all sea turtles and their products, and disturbance of sea turtles or their nests	maximum fine of \$550,000 or 4 years imprisonment



4.3. Indicate any legal instruments that are currently in the process of being approved.

In process: new island nature ordinance for Bonaire which will prohibit catch and possession of all sea turtles and their products, and disturbance of sea turtles or their nests, punishable by a maximum fine of \$550,000 or 4 years imprisonment. Expected to pass end of 2005.

4.4. Public and private institutions involved in sea turtle conservation

Institution/ Entity	Responsibilities		
Marine Park management organisations on each of the islands	patrolling of the marine park and enforcement of the rules and regulations		
Coast Guard of the Netherlands Antilles & Aruba	enforcement of national and island legislation in the territionial waters of the islands, and the Economic Fishery		
Customs	enforcement of the CITES regulations		
Foundation Sea Turtle Conservation Bonaire (STCB)	NGO working to increase public awareness and on monitoring of sea turtle nesting and tagging of sea turtles.		
St. Eustatius National Parks Foundation	Aside from management of marine park, also working on increase of public awareness and on monitoring of nesting.		

5. Exceptions

Programs involving extractive use (include Management Plan) None

6. Conservation Efforts


6.1 General description of the sea turtle protection and conservation program

The Netherlands Antilles was one of the first states in the Wider Caribbean area to produce a Sea Turtle Recovery Action Plan (STRAP), in 1992, in close collaboration with the Wider Caribbean Sea Turtle (WIDECAST) network under the Specially Protected Areas and Wildlife (SPAW) Protocol of the Cartagena Convention for the protection and development of the marine environment of the Wider Caribbean. However, this has not yet been updated and evaluated since its publication, and there is no current overarching policy plan for all the islands.



Constitutionally, executive responsibility for the protection of sea turtles lies with the individual island governments, which do not have specific sea turtle protection and conservation programs, except through government-subsidized NGOs that manage the island's marine protected areas, which in St. Eustatius and in Curaçao include nesting beaches. The national government actively enforces sea turtle protection regulations through the Coastguard of the Netherlands Antilles & Aruba. In addition the National Government subsidizes two sea turtle monitoring and tagging programs, one in St. Eustatius and one in Bonaire.

6.2 Relevant Projects and Activities



Project/Activities	General objective	Results obtained	Duration	
1 Toject/Activities	General objective	Results obtained		Until
Sea Turtle Conservation Bonaire (STCB) Sattelite tracking program STCB in-water survey: tagging, measuring, and weighing of sea turtles captured in the water.	Monitoring and research of Sea Turtles on Bonaire Monitoring and research of Sea Turtles on Bonaire	6 turtles (4 Ei, 2 Cm) fitted with sattelite transmitters. Additional 4 turtles (3 Ei, 1 Cm) fitted w transmitters in 2005 Various foraging and adult male turtles have been tagged, measured and weighed	2003 2003	ongoing
Dutch Caribbean Nature Alliance Sea Turtle Outreach Program: Joint information, education and outreach program of the islands Bonaire, St. Maarten, St. Eustatius and Saba	Educate, change attitudes and build grass level support for sea turtle conservation	Posters, button and brochures produced and distributed. School visists by educational officers on the islands	2004	2005
St. Eustatius National Parks Foundation (STENAPA) sea turtle conservation and monitoring programme: nesting beach monitoring and tagging.	beach, and increased public awareness.	Detailed records of nesting sea turtles in 2004 (Dc, Cm, and Ei). Protection of beach against sand mining. Increased support for sea turtle conservation	2003	ongoing
Dutch Caribbean Nature Alliance (DCNA) Windward Islands sea turtle satellite tracking program	_	2 turtles (1 Cm, 1 Ei) fitted with transmitter	2005	2006


7. International Cooperation

The Netherlands Antilles is party to the Specially Protected Areas and Wildlife (SPAW) Protocol of the Convention for the Protection and Development of the Marine Environment of the Wider Caribbean (Cartagena Convention). The collaborative program of SPAW and WIDECAST has been instrumental in preparing numerous Sea Turtle Recovery Action Plans (STRAPs) for countries in the Wider Caribbean, among which the STRAP for the Netherlands Antilles.



8. National Directory

Name	Institutional affiliation	Line of work / Specialty	Telephone	Fax	E-mail	Website
Buurt, G. van	Agriculture & Fisheries Service, Curação	Fisheries	(5999)737- 4694		vanbuurt@gmail.co m	
Caballero, A.	St. Maarten Nature Foun dation	Marine Park Manager, coordinator sea turtle monitoring program	(599 5) 420267		naturesxm@megatr opic.com	http://www.naturefoundati onsxm.org/
De Meyer, K	Dutch Caribbean Nature Alliance (DCNA)	Executive Director	(599 7) 860675		kdm@telbonet.an	www.dcnanature.org/
Debrot, A.O.	Caribbean Research and Management of Biodiversity (Carmabi)	Scientific Director	(599 9) 4624242		adebrot@cura.net	www.carmabi.org
Esteban, N	St. Eustatius National Parks Foundation (STENAPA)	Park Manager and Sea Turtle Project director		(599 3) 182884	manager@statiapar k.org	www.statiapark.org/
Harrision, E.	St. Eustatius National Parks Foundation (STENAPA)	Sea Turtle Programme Coordinator	(599 3) 182884	(599 3) 182884	harrison_emma@ho tmail.com	www.statiapark.org/
Hoetjes, P.	Dept. of Environment	Senior Policy Advisor	(599 9) 4669307	(599 9) 4610254	paul@mina.vomil.an	http://mina.vomil.an
Nava, M.	Sea Turtle Conservation Bonaire	Sea turtle monitoring Project Director	(599 7) 900433		stcb@bonaireturtles. org	www.bonairenature.com/t urtles/



9. Sources of Information

Buurt, G. van. Agriculture and fisheries Service, Curação. Personal communication 2005.

Caballero, A. 2005. St. Maarten Nature Foundation. Personal communication.

Dam, R. van. 2005. Sea Turtle Conservation Bonaire. Personal communication.

Debrot, A.O. and L.P.J.J. Pors. 1995.

Sea Turtle Nesting Activity on Northeast Coast Beaches of Curacao, 1993. Caribbean Journal of Science, Vol. 31, No. 3-4, 333-338.

Debrot, A.O., et al. 2005. New Sea Turtle Nesting Records for the Netherlands Antilles Provide Impetus To Conservation Action, in press.

Esteban, N. and Le Scao R. 2004. Sea Turtle Conservation and Monitoring Programme, Jan. 2004. Progress Report to the KNAP Fund.

Harrison, E. 2005. St Eustatius Sea Turtle Conservation Programme, Annual Report 2005. April 2006.

Nava, M. 2005. Sea Turtle Conservation Bonaire. Personal communication.

Nava, M., Uhr A, and van Dam R. Sea Turtle Conservation Bonaire, Progress Report for 2005. January 2006.

Sybesma, Jeffrey. 1992. WIDECAST Sea Turtle Recovery Action Plan for the Netherlands Antilles (Karen L. Eckert, Editor). CEP Technical Rep. no. 11. UNEP Caribbean Environment Programme, Kingston, Jamaica. 63p.

10. Annexes