

Honduras Annual Report 2011

IAC Annual Report General Instructions

Annex IV of the Convention text states that each Contracting Party shall hand in an Annual Report. To complete this Annual Report, Focal Points should consult with various stakeholders involved in sea turtle issues. If you have any questions regarding this Annual Report, please write to the PT Secretariat at secretario@iacseaturtle.org

Please note that the date to submit this Annual Report is August 12th of 2011.

Part I (General Information)

Please fill out the following tables. Add additional rows if necessary.

a._ Focal Point

Institution	Secretary of Natural Resources and the Environment (SERNA)			
Name	Rafael Amaro García, Lawyer			
Date Annual Report submitted	November of 2011			

b._ Agency or Institution responsible for preparing this report

Name of Agency or Institution	Department of Biodiversity (DiBio)
Name of the person responsible for completing this report	David Jaén
Address	Colonia Alameda, Avenida Tiburcio Carias, casa 1414, Tegucigalpa.
Telephone(s)	22325078
Fax	22377693
E-mail	22325078

c._ Others who participated in the preparation of this report

Name	Agency or Institution	E-mail
Claudia Gisel Diaz	Metropolitan University of	gisselayala@yahoo.com
	Honduras	
Miguel Ángel	Specialist of the Fisheries	medinamedina502@yahoo.com
Medina Ramos	Administration's Research	



Honduras Annual Report 2011

	Department (DIGEPESCA), Secretary of Agriculture and Livestock (SAG)	
Karen Rico	Assistant/Head of the International Compliance Unit / National Climate Change Division (SERNA)	cambioclimatico.hon@gmail.com
Pamela Ortega	Technical Assistant- Bay Island Conservation Association (BICA-Utila)	pamela.ortega@bicautila.org
Marcio Aronne	Researcher, Cayos Cochinos Foundation	marcioaronne@gmail.com

Part II (Policy and Management)

a._ General description of activities carried out for the protection and conservation of sea turtles

In accordance with Articles IX and XVIII of the text of the Convention, each Party shall establish monitoring programs, policies and plans for implementation at a national level for the protection and conservation of sea turtles and their habitat.

As a result, the Party shall report on the action plans, management plan or other types of instruments, describing their location, the species considered and the actions implemented by governmental, non-governmental and private institutions related to sea turtles.

In addition to the above, please fill out the following tables and explain the level of progress in the comments column.

	YES/NO/ In Progress	Comments
Does your country have a national plan of action in	In Progress	We are currently preparing a proposal for the sea turtle action
accordance with Article XVIII?		and/or protection plan in Honduras,
		we hope to obtain funds from the
		MAREA project
Does your country have policies	In Progress	There are currently sea turtle
and programs at local and		protection agreements in the Gulf of
regional levels in accordance		Fonseca, but a broader proposal that
with Article XVIII?		includes the rest of the species found
		in the Caribbean Sea (Atlantic
		Ocean) still needs to be done. This



Honduras Annual Report 2011

		task is included within the National Plan that MAREA will be funding.
Does your country have	No	Joint projects between governmental
monitoring programs in		institutions and NGOs are only
accordance with Article IX?		being carried out to protect the
		Lepidochelys olivacea turtles in the
		Gulf of Fonseca, the <i>Dermochelys</i>
		coriacea in the Mosquitia,
		Eretmochelys imbricata in Cayos
		Cochinos and the Bay Islands, little
		information is known about the rest.

b._ National legislation and international instruments related to sea turtles adopted in the preceding year

Describe any national regulations, international agreements and other legal instruments adopted during the preceding year (April 30, 20XX-April 30, 20XX) related to sea turtles and/or relevant activities. Provide a reference and attach the digital file for the legislation and its corresponding number. The laws adopting the international legislation should be included, when they exist.

	National Legislation	
Type and name of legal instrument (No.)	Description (Range of application)	Sanctions(s) Imposed
AGREEMENT No. 380-05	A ministerial Agreement from July 29 of 2005, that defines the "Environmental Verification and Control Commission" of the Gulf of Fonseca (CVC-Golf), which is responsible for the Gulf of Fonseca Sea Turtle Project, specifically for the <i>Lepidochelys olivácea</i> species. This responsibility is legally transferred to them by the Secretary of Agriculture and Livestock through Agreement No.796-03, of September 1 of 2003.	importation, use and possession of eggs, parts and sub-products of olive ridley turtles (<i>Lepidochelys olivacea</i>) that nest on beaches within the Gulf of Fonseca. SIXTH: Those who break this Agreement will be sanctioned according to that stipulated by
Decree 154, of the 1959 Fisheries Law	The Secretary of Agriculture and Livestock, through the General Direction of Fishing and Aquiculture, is given the task of ensuring the protection,	



Honduras Annual Report 2011

General Law of the Environment, Decree	conservation and sustainable use of hydro-biological resources. Articles 55, 56, 57 and 58, mention that one of the						
No. 104-93	responsibilities of SERNA is to protect coastal marine resources found within beach, coral reef and other ecosystems and that their use must be sustainable, not causing any significant ecological changes. It also mentions that the preparation of an Environmental Impact Assessment is mandatory for any coastal development, in order to prevent and mitigate environmental degradation and/or contamination.						
	International Instruments						
Treaty, Convention, Ag	greements, Memorandum of Understanding	Year signed and/or ratified					
	Agreement with the Inter-American Convention for the Protection and Conservation of Sea Turtles (IAC) 1999-2006 (ratified)						
Convention on Biological Diversity (CBD) 1993							
CITES 1979							
Ramsar Convention 2008 (ratified)							
Convention on Migratory	Convention on Migratory Species 2007						

Note: If this is the first time a country is submitting this information, please include all pertinent national legislation and international instruments currently in force.

c._Actions for compliance with national and international legislation

c.1 IAC Resolutions

Fill in the following tables for each of the IAC Resolutions listed below. In the case that a Resolution does not apply to your country, please mark the box RESOLUTION DOES NOT APPLY, and if a specific question does not apply, please mark the column DOES NOT APPLY. If you need more space to describe these actions, please attach additional pages and note the resolution and question number to which you are responding.



Honduras Annual Report 2011

Resolution CIT-COP2-2004 R1: Conservation of leatherback turtles (*Dermochelys coriacea*)

ACCORDING TO RESOLUTION CIT-COP2-2004-R1, REPORT WHETHER YOUR COUNTRY:

			RESOLUTION DOES NOT APPLY	DOES NOT APPLY
IS COMPLYING WITH THE FOLLOWING:	YES	NO	DESCRIBE ACTION (*)	DOES NOT APPLY
1a) Have you created conservation plans and long-term programs that can reverse the critical situation of the leatherback turtle in the Eastern Pacific?			We only have leatherbacks nesting in the Caribbean Sea	X
1b) Are you implementing these conservation plans and monitoring programs?				X
2a) Have you taken conservation measures to significantly reduce the use of leatherback turtle products and byproducts?		X	We have leatherbacks in the Caribbean Sea, but no conservation measures have been taken.	
2b) Do you evaluate these conservation measures?		X		
3a) If your country has leatherback turtle nesting beaches in the Eastern Pacific: Have you taken conservation measures to protect the nesting sites and their associated habitats?				X
3b) Do you evaluate the conservation measures taken to protect those nesting sites and their associated habitats?				X
4. Has your country adopted fishing techniques that reduce incidental capture and mortality of this species?		X		
5a) Is your country collecting information on incidental capture of leatherbacks in the following fisheries: Artisanal fisheries				
i) Long-line		X	Does not occur in the Pacific, but it does in the Caribbean	
ii) Gillnets		X	Does not occur in the Pacific, but it does in the Caribbean	
iii) Other fishing gear (indicate which one(s))		X		
Industrial fisheries				
i) Long-line				X
ii) Gillnets				X
iii) Other fishing gear (indicate which one(s))				X
5b) Have you provided the IAC with information on incidental capture of leatherbacks in the following fisheries:				
Artisanal fishing	1	1		
i) Long-line		X		
ii) Gillnets	X		It is given to high seas fishermen, normally	



Honduras Annual Report 2011

			in the Bogas Bobel Savanna Keys, in the Caribbean Sea.	
iii) Other fishing gear (indicate which one(s))				X
Industrial fisheries	ı	ı		•
i) Long-line		X	Unknown	
ii) Gillnets		X	Unknown	
iii) Other fishing gear (indicate which one(s))	X		Trawl nets in shrimp fisheries are the ones that cause the most damage in the Caribbean Sea.	
6. Have you established agreements and/or understandings with countries fishing within international waters to adopt fishing techniques that reduce incidental capture of leatherback turtles? List which countries:		X		
7. Have you encouraged other non-Party states to the IAC, carrying out activities that affect leatherback turtles, to adopt measures in favor of their conservation, by means of bilateral, multilateral or regional contacts?		X		
8. Have any cooperative agreements or alliances been established with pertinent organizations? List:	X		There are various agreements with NGOs to protect and manage Coastal Marine Protected Areas, among them are the Cayos Cochinos Foundation, Bay Island Conservation Association BICA-Utila-Roatán, Roatán Marine Park, and the Defenders of the Gulf of Fonseca's Flora and Fauna Committee, which include the management of Sea Turtle Nesting Beaches within their Management Plans.	

^(*) Specify actions implemented, name of the project or relevant document, location, objective(s), institutions responsible, contact, financial or other support (optional), results (both positive and negative) and duration.

Resolution CIT-COP3-2006 R-1: Hawksbill turtle conservation (*Eretmochelys imbricata*)

ACCORDING TO RESOLUTION CIT-COP3-2006-R1, REPORT WHETHER YOUR COUNTRY:

]		OLUTION DOES NOT APPLY	
IS COMPLYING WITH THE FOLLOWING:	YES	NO	DESCRIBE ACTION (*)	DOES NOT APPLY
1. Has your country promoted synergies with other Conventions, treaties, international organizations, and/or regional fisheries bodies on the management and conservation of hawksbill turtles and their habitats? Indicate which one(s).			NOAA and the Natural Marine Fisheries Service have provided us with technical training on proper use of TED's.	
2 a) Are you strengthening monitoring of the illegal use and trade of hawksbill turtles and their products?		X	Nothing is being done.	
2 b) Are you enforcing pertinent hawksbill legislation?		X	There is no such legislation.	



Honduras Annual Report 2011

2 c) Are activities being carrie	ad out in order to ston				
illegal trade of hawksbill prod			X	Nothing is being done	
g p	Genetics		X		
	Migratory behavior		X		
	Location and				
	conservation status		X		
	of foraging habitats.				
	Location and				
	conservation status		X		
	of prey species.				
3. Does your country support and strengthen the research and monitoring activities required to improve the scientific basis of conservation measures for the hawksbill turtle? Especially in:	Population dynamics at foraging sites		X	The foraging sites for this species in the Caribbean Sea are generally unknown since no specific study has been carried out on this subject; however, turtles of different life stages have been observed feeding in different areas according to personal communications with other research sources such as: Operation Wallacea, Biosphere Expedition and HCRF.	
	Integrity of nesting habitats	X		Nesting sites have been identified, especially in Cayos Cochinos, which are considered to be areas with little disturbance from anthropogenic sources. Furthermore, there are nesting sites in the Bay Islands and the Honduran Miskito, but in the latter no protection activities have been carried out.	
	Others (specify)		X		
4. As indicated in the	,			It is known that many are captured in the	
recommendations from	1			area of the Honduran Miskito, however,	
FAO's Technical Meeting on the conservation of			X	the boat captains do not give us any	
on the conservation of marine turtles and fisheries	J			information and they are not obligated to do so by the government.	
that was held in Bangkok in				do so by the government.	
2004 and adopted by the 26th Session of FAO's Fisheries Committee (COFI), does your country carry out any activities mentioned in a) and/or b)?	mitigate incidental		X	Initiatives in this field have been made; however, no systematized structure is in place that would provide us with statistical information on the matter.	
5. Does your country apply					
the precautionary approach when considering proposals for seismic exploration on priority marine habitats of the hawksbill turtle?			X		
6. Indicate if your country is strengthening the protection of important nesting and foraging habitats by declaring protected areas and regulating	a) Protection of nesting habitats		X	Protection initiatives exist, however, more information is needed from the field in the case of the Caribbean Sea, but in the Gulf of Fonseca various nesting beaches are being protected, but have no legal backing.	
anthropogenic activities that adversely impact these habitats.	b) Protection of feeding habitats		X	The information needed from the field has not been gathered	



Honduras Annual Report 2011


		We are currently in the process of	
		researching this matter together with	
7. Does your country promote exchange of		ICAPO, and NGO located in El Salvador	
technical capacity and collaborative research on		and Nicaragua. They are currently using	
hawksbill habitats among Parties as well as non	\mathbf{X}	satellite tags in these countries, and hope	
Parties and other involved organizations in the		to do the same in Honduras. An analysis	
Area of the Convention?		of hawksbill populations and migration	
		routes in the Pacific are currently being	
		done in order to monitor their sightings.	

Resolution CIT-COP3-2006-R2: Reduction of the adverse impacts of fisheries on sea turtles

ACCORDING TO RESOLUTION CIT-COP3-2006-R2, REPORT WHETHER YOUR COUNTRY:

IS COMPLYING WITH THE FOLLOWING:	YES	NO	DESCRIBE ACTION (*)	DOES NOT APPLY
1.Adopted the "Guidelines to Reduce Sea Turtle				
United Nations Food and Agriculture Organizat				
A.Research and monitoring of adverse impact o	f fisheri	es on sea	turtles	
Collect information by fishery	X		Yes, however, it is only mandatory for the industrial shrimp fisheries in their use of TEDs on all of their fleets	
Observer programs		X		
Research on sea turtle/fishery interactions		X		
Information on non-Party vessels		X		
Cooperation with non-Party states to obtain information		X		
B. Mitigation measures for the following fisheri	es:	•		
i) Long-line		X		
ii) Gillnets		X		
iii) Trawling (e.g., 1. TEDs: specify legally approved TEDs, their dimensions, material, and target species for that fishery, 2. time-area closures: specify geographical area, time of closure and target species for that fishery, 3. tow times and/or 4. other measures) iv) Other fishing gear (indicate which	X		In regards to the seasonal-spatial closure, it only applies to the Pacific side and not the Caribbean Sea.	
one(s))		X		
C.Training, education and dissemination				
Training, education and dissemination activities	X		Almost all of the NGO's have established some type of awareness campaign for sea turtle protection, in almost all of the country's Coastal marine Protected Areas,	

^(*) Specify actions implemented, name of the project or relevant document, location, objective(s), institutions responsible, contact, financial or other support (optional), results (both positive and negative) and duration.



Honduras Annual Report 2011

			whether through media, schools or neighboring communities along the Pacific and Caribbean coasts.	
D. Harmonization of policies and legislation			•	
Modifications to instruments		X		
E. Capacity building	,		·	
Creation of a national sea turtle committee/network	X			
F. Financing				
• Financial support obtained to implement guidelines in this resolution		X		
G. Socio-economic considerations				
 Support socio-economic activities that help mitigate adverse impacts of fisheries on sea turtles 		X		
H. Other aspects				
 Environmental impact studies for mariculture projects 	X			
2. Sent information and documents on sea turtles created by your country to the Secretariat of the Convention? List documents.		X		
3. Initiated activities that assist the Convention Secretariat in contacting non Party States through established mechanisms, especially in the area of the Convention, so that they may provide, in a cooperative spirit, the Secretariat with available data on incidental sea turtle catches in their fisheries?		X		
4. Supports the Convention Secretariat, through established mechanisms, to commence discussions with regional fishery management organizations in order to develop Memorandum of Understandings.	X		Memorandums of Understanding have been signed between DIGEPESCA and NOAA, in order to develop and implement new mechanisms for installing TED's.	

Resolution CIT-COP4-2009-R5: Adaptation of sea turtle habitats to climate change

ACCORDING TO RESOLUTION CIT-COP4-2009-R5, REPORT WHETHER YOUR COUNTRY:

IS COMPLYING WITH THE FOLLOWING:	YES	NO	DESCRIBE ACTION (*)	DOES NOT APPLY
1 a) Have marine and coastal habitats on which			The Government of Honduras has	
sea turtles depend been included in national plans and programs for adaptation to climate change?			adopted a National Strategy for Climate Change that has identified	
Specify habitats and plans			the coastal marine system and	
			biodiversity as one of their priority	
			sectors for proposing adaptation measures. Habitat identification	
			or further specific plans have not	
			yet been done, but are currently	
	X		underway.	

^(*) Specify actions implemented, name of the project or relevant document, location, objective(s), institutions responsible, contact, financial or other support (optional), results (both positive and negative) and duration.



Honduras Annual Report 2011

1 b) Are these plans for adaptation to climate				
change being implemented?		X		
2 a) Are corrective measures and measures on	1	71	Management plans and/or	
adaptation to climate change included within			programs have been implemented	
management plans and/or protection and			by various stakeholders in	
conservation programs for sea turtles and their			different areas of the country,	
habitats?			especially within the Gulf of	
naoitais:			Fonseca. However, the	
			development of a system that is	
			able to compile all of this	
			information has not been	
			achieved, which would allow us to	
			systematize all actions being	
			carried out at a national level, for	
			example in the case of mangrove	
			reforestation in the area, which is	
	v		being done by CODDEFFAGOLF	
2 b) Are view evaluations the same of	X		and SERNA's Pro-mangle project.	
2 b) Are you evaluating the corrective measures			Biophysical spaces for ecosystem	
and measures on adaptation to climate change			conservation have been	
included within management plans and/or			established in regards to critical	
protection and conservation programs for sea			areas effected by climate change	
turtles and their habitats?			that were not designated nesting	
			beaches, therefore, ensuring	
			arrival and greater nesting success	
	37		for olive ridley turtles	
	X		(Lepydochelis olivacea).	
3. Have you identified any organizations or			The National Climate Change	
pertinent expert groups as possible partners to			Division, the Biodiversity	
work on the topic of adaptation by sea turtles to			Department of the Secretary of	
climate change? Please list.			Natural Resources and	
			Environment (SERNA), the	
			National Conservation and	
			Forestry Development Institute,	
			Protected Areas Wildlife (ICF),	
			General Fisheries Department	
			(DIGEPESCA) of the Secretary of	
			Agriculture and Livestock (SAG),	
			CODDEFFAGOLF, the Tourism	
			Institute of Honduras (IHT),	
			Cayos Cochinos Foundation, Bay	
			Island Conservation Association	
			(BICA-UTILA), ZOLITUR,	
			College of Biology, National	
			Autonomous University of	
	X		Honduras (UNAH).	
4. Have you carried out research and monitoring			Currently the Pro-mangle Project	
to improve knowledge of the effects on, and			is creating a coastal marine	
vulnerability of sea turtles and their habitats, to			sensitivity map that includes a	
climate change?			rapid environmental assessment of	
Cimino Cinnigo.			the anthropological interventions	
	X		in the ecosystem.	
5 Has your country hosted canacity building	21		in the ecosystem.	
5. Has your country hosted capacity building workshops for monitoring techniques and/or				
adaptation to climate change?		X		
•	V	Λ	A =i	
6. Has your country implemented mitigation	X		An environmental licensing	
measures for non-climatic threats as a way to			system exists for coastal	



Honduras Annual Report 2011

improve the resilience of populations to the		development projects that takes	i
impacts of climate change? Specify which ones.		into consideration all of the	ì
		environmental protection and	ì
		resource conservation measures.	i

^(*) Specify actions implemented, name of the project or relevant document, location, objective(s), institutions responsible, contact, financial or other support (optional), results (both positive and negative) and duration.

c.2 National and International Mandates

List actions that are being carried out to comply with national and international mandates (Ex: inspections, confiscations, sanctions, etc.)

A-/ See annexed agreement 380-05 on the protection of olive ridleys (*Lepidochelys olivacea*). Honduras forms part of the Convention on Trade of Flora and Fauna (CITES), adopting its decisions. Furthermore, it has a Binational Transboundry Operations Manual for the commercialization and trade of flora and fauna between Honduras and Guatemala.

d._Application[submission] of exceptions established in the Convention

Describe in detail the exceptions allowed in accordance with article IV, item 3(a,b,d) and Annex IV of the text of the Convention, in accordance to the procedure established by the COP (Doc. CIT-COP5-2011-R2). Attach management program.

Part III (Research information)

a._ Threats

Describe threats (Coastal development, incidental capture, direct use, contamination and pathogens, and climate change) by species, with information on the area and activities taken to control them in the following table. Lo = Lepidochelys olivacea; Lk = Lepidochelys kempii; Dc = Dermochelys coriacea; Ei = Eretmochelys imbricata; Cc = Caretta caretta; Cm = Chelonia mydas.

Species	Threat(s)	Actions
Lo	Egg poaching and destruction of nests by human	Closures, agreements,
	activities	bans, sanctions and fines
Lk	Unknown	
Dc	Egg poaching, incidental fishing by shrimp	Use of TED's during
	trawl nets, gillnets for scaly fish	shrimp and scaly fish
		season
Ei	Egg poaching, meat consumption, nest	Use of TED's and
	destruction, use of carapaces, unregulated	Closures for shrimp fishing
	incidental fishing	affecting bycatch



Honduras Annual Report 2011

Cm	Egg poaching, meat consumption, nest	Use of TED's and
	destruction, use of carapaces, unregulated	Closures for shrimp fishing
	incidental fishing	affecting bycatch
Cc	Egg poaching, meat consumption, nest	Use of TED's and
	destruction, use of carapaces, unregulated	Closures for shrimp fishing
	incidental fishing	affecting bycatch

b._ Research

Describe scientific research that is being carried out in the country relating to sea turtle population assessments including tagging, migration, and genetic studies, as well as those relating to conservation issues including habitat monitoring, fisheries interactions, disease, etc. Provide a list of references for the information used in this report and note how to obtain them when needed.

A-/ There is no systematized program of all scientific research that provides an overview of the population dynamics, reproductive cycles, migrations, etc., of sea turtles in Honduras.

However, there is an NGO called ProTECTOR, which is currently tagging turtles and has taken biometric data on *Lepidochelys olivacea* turtles in the Gulf of Fonseca.

It is estimated that over the course of more than 4 years, ProTECTOR has taken biometric data, but has yet to formally present a complete report on this biological monitoring to the governmental authorities, at least the General Department of Biodiversity has not been fully informed of their activities.

Therefore, we believe it is very important that the governmental authorities create a monitoring project, and would not have to depend on any NGO.

c. Other activities

Include information on: environmental education activities, programs to establish and manage protected areas, and cooperative activities with other Party countries.

R-/ We currently do not have any structured environmental education programs, management programs, or reserves established just for sea turtle protection, however, isolated activities are carried out on these topics, even though there are various NGO's like Cayos Cochinos Foundation, BICA-Utila, CODDEFFAGOLF and others that have sea turtle protection and environmental education programs included within their activities.

As for reserves, various coastal marine protected areas already exist that include the protection of sea turtle nesting beaches, among them are; Cedeño, Punta Ratón, El Venado and Punta Condega Beaches located in the Gulf of Fonseca, some resources are



Honduras Annual Report 2011

also being spent to protect other nesting beaches in: Bay Islands, Cayos Cochinos, Trujillo, Laguna de Caratasca, Brus Laguna, Tela, among others, many of these beaches are already protected under the National System of Protected Areas.

In regards to cooperation with other countries, there is still not yet a cooperative agreement for sea turtle protection, but an analyze is currently being created between the NGO ICAPO of El Salvador and Honduras in order to establish a co-management of hawksbill turtles in the Gulf of Fonseca.

Part IV: Annexes

Table 1: Species Present

Place an X in the box when the species listed is present in the oceanographic basins of your country as established in Article III of the text of the Convention. Lo = Lepidochelys olivacea; Lk = Lepidochelys kempii; Dc = Dermochelys coriacea; Ei = Eretmochelys imbricata; Cm = Chelonia mydas; Cc = Caretta caretta.


Species	Pacific Ocean	Atlantic Ocean	Caribbean Sea
Lo	X		
Lk		X	
Dc		X	
Ei		X	
Cm		X	
Сс			



Honduras Annual Report 2011


Table 2: Important nesting sites for sea turtle conservation

- a. This table is intended to report information on the priority nesting beaches (for example, sites with greater abundance, endemism, genetic importance, others) for each species. For beaches that have multiple species nesting, enter that beach under the list for the primary nesting species. When entering information on nesting beaches, information is to be entered for each species independently. Indicate the names of nesting sites and the nesting season months for each site.
- b. Geographic location: Specify latitude and longitude in degrees, minutes and seconds provide one or two points of reference for nesting sites (if available).
- c. Extension: Provide the total length (in Kilometers) of the nesting beach.
- d. Declared protection area: Indicate if the area is declared as some type of protected area.
- e. Protection measures: Indicate if any type of protection measures are in place at the nesting site (For example, turtle safe lights).
- f. Annual nesting abundance: Where possible, provide information on the total number of females and/or nests deposited at the nesting beach. If a specific value is not available, please provide a range for annual number of nesting females or nests deposited. If data are unavailable, enter 'unknown' or 'unavailable'. The ranges for annual number of females are: 0-10, 11-100, 101-500, 501-1000, 1001-5000, 5001-10000, 10001-50000, 50001-100000, >100000. The ranges for annual number of nests are: 0-10, 11-100, 101-500, 501-1000, 1001-5000, 5001-10000, 10001-100000, 100001-500000, >500000. On a separate sheet, provide a brief description/justification on why each site that was mentioned is considered important (sites with greater abundance, endemism, genetic, others). Include historical information (graphic and/or tables) showing the population status of each species present at the site.
- g. Information from tagging program: Indicate if there have been any tagging activities at the nesting beach. This includes flipper tagging, passive integrated transponder (PIT) tagging, and satellite telemetry programs. If possible, on a separate sheet or as attached reference provide greater detail about the type of tagging efforts conducted. Also provide satellite telemetry maps or flipper tag recovery information if available.
- h. Tissue sampling: Indicate if there has been tissue sampling conducted at this site. This includes skin, blood, and other body tissues. On a separate sheet, or as attached references, describe these tissue sampling programs in greater detail. For example, were samples collected for genetic, contaminant, and/or stable isotope studies?



Honduras

	Name of Priority						G	Geog	ıraphi	c Loc	ation	(Lat/L	ong)	in D	egree	es, M	inute	s, and	Sec	onds							(km)		sə ou	Annual Abun	Nesting dance	ogram	guild
Spp	Nesting Site (Regular nesting)	Season					Beg	inn	ing												Er	ndin	ıg				Extension (km)	Declared Protection Area	Protection Measures	Females	Clutches	Tagging Program	Tissue Sampling
Lo	Amapala <i>VA</i>	Aug- Oct		0	,		,	N		0	,		"	W	' to		0	-		,	' I	N	0	,	"	W	850 mts	No	No			No	No
	Boca Rió Viejo	Aug -Oct		0			"	N		0	,		"	W	to		0	,		,	' 1	N	0	,	"	W		Yes	RAMSAR Site				
	Delgadit os <i>CH</i>	Aug -Oct		0	,		"	N		0	,		"	W	to		0	,		,	' 1	N	0	,	"	W		Yes	RAMSAR Site				
	Punta Ratón CH	Aug- Oct	1 3	° 7	,	20	"	N	8 7	0		3	"	W	to		0	,		,	· I	N	0	,	"	W	5.6 Km	Yes	RAMSAR Site				
	Cedeño y Pt. Condega CH	Aug- Oct		0			,,	N		0	,		"	W	to		0	,			,	N	0	,	"	W		Yes	RAMSAR Site				
	Boca Rió Viejo <i>CH</i>	Aug- Oct		0	,		"	N		0			"	W	to		0	,		,	. 1	N	0	,	"	W		Yes	RAMSAR Site				
	El Carretal <i>CH</i>	Aug- Oct		0	,		"	N		0	,		"	W	to		0	,		,	· I	N	0	,	,,	W	14 Km	Yes	RAMSAR Site				
Lk	Unknown																																
Dc	Plaplaya GAD	Mar -Oct		0	,		"	N		0	,		"	W	to		0	,			' I	N	0	,	"	W	11 Km	Yes Río Plátano Biosphere					




Honduras

	,																					ĺ					Reserve					
	Brus Laguna <i>GAD</i>	Mar -Jul		0	,		"	N	7	0		'			W	to	0	,	"	N	c	>	,	"	V	15 Kn						
	Tocamac ho CO-GAD	Jul- Oct		0	,		"	N	1	0		,			w	to	0	,	"	N	(,	"	V	8 Kn	1					
	Batalla <i>GAD</i>	Jul- Oct		0	,		"	N	1	0		,		"	W	to	0	,	"	N	()	,	"	V	4 Kn		RAMSAR Site				
	Ibans <i>GAD</i>	Jul- Oct		0	,		,,	N	1	0		,			w	to	0		,	N			,	"		5 Kn	Yes Río Plátano Biosphere Reserve					
į	Barra Caratasc a GAD	Jul- Oct		0	,		,	N	J	0						to	0			N)	,	"	,	46	Yes Río Plátano Biosphere					
	Cocobila <i>GAD</i>	Jul- Oct		0	,		,,			0						to	0		,	N			,	"	,	3	Yes Río Plátano Bioshpere					
	Cauquira GAD	Jul- Oct		0	,		"			0		'				to	0	,	"	N	(,	"	,	15						
	Bahía de Tela <i>ATL</i>	April -Oct		0	,		"	N	1	0		,		,,	W	to	0	,	"	N	(,	"	V		Jeannette Kawas National Park	RAMSAR Site				
	Pumkin Hill		1 6		0 ,	21	"	N	0 8 6	0	5 3	' 9	0		W	to	0			N)	,	"	V	2 km	No	No	6	9	Yes	No




Honduras

Playa 3 Cayos Cochinos IB	Jun- Nov	0	,		"	N	0		•	,	W	to	0		"	1	N	0	,	=	W	3 Ha	Yes Natural Marine Monument			
Playa 2 Cayos Cochinos IB	Jun- Nov	0			"	N	0		,		W	to	0	,	,,	1	N	0	,	"	W	1 Ha	Yes Natural Marine Monument			
Plaplaya <i>GAD</i>	Mar- Oct	0	,		"	N	0	į	•		W	to	0		"	1	N	0	,	"	W	11 Km	Yes Río Plátano Biosphere Reserve			
Cayos Vivorillo s GAD	Jul- Oct	0	,		"	N	0		•	=	W	to	0		"	1	N	0	,	"	W	0.7 Ha	Yes Corral Banks			
Cayo Bobel <i>GAD</i>	Jul- Oct	0	,		"	N	0			:	w	to	0		"	1	N	0	-		W	1.69 Ha	Yes Corral Banks			
Cayo Sabana <i>GAD</i>	Jul- Oct	0	,		"	N	0		,		w	to	0	,	"	1	N	0		"	W	0.7 Ha	Yes Corral Banks			
Cayo Bogas <i>GAD</i>	Jul- Oct	0	,		"	N	0				w	to	0	,	"	1	N	0	,	"	W	1 Ha	Yes Corral Banks			
Cayo Sur <i>GAD</i>	Jul- Oct	0	,		"	N	0		,	-	W	to	0	-	"	N	N	0	,		W		Yes Corral Banks			
Tocamac ho CO-GAD	Jul- Oct	0			"	N	0		,		w	to	0		,,	ı	N	0	,	"	W	8 Km				
Barra Caratasc	Jul- Oct	0	,		"	N	0		,	"	W	to	0	,	,,		N	0	,	"	W	46	Yes Wildlife			




Honduras

a <i>GAD</i>																						Reserve			
Cauquira GAD	Jul- Oct	0	,	"	N	J	0			W	to		>	,	"	N		,	"	W	15 Km				
Utila <i>IB</i>	Jul- Oct	0	,	"	1	1	0	,		W	to	c	0	,	"	N	1	,	"	W		Yes National Marine Park and Wildlife Reserve			
Roatan <i>IB</i>	Jul- Oct	0	,	"	ı	1	0	,	"	W	to				"	N		•	"	W		Yes National Marine Park and Wildlife Reserve			
Bahía de Tela <i>ATL</i>	April -Oct	0	,	"			0	,	"	W	to	(>	,	"	N		,	"	W		Yes Jeannette Kawas National Park	RAMSAR Site		
Guanaja <i>IB</i>	Jul- Oct																					Yes Wildlife Reserve			
El Carretal <i>CH</i>	Ago- Oct	0	,	"	N	1	0	,	"	W	to	c	>		"	N		,	"	W	14 Km	Yes	RAMSAR Site		
Las Gaviotas <i>CH</i>	Jul- Oct	0	,	"	ı	1	0	,	"	W	to	c	o l	,	"	N		,	"	W		Yes	RAMSAR Site		
Plaplaya <i>GAD</i>	Mar- Oct	0	,	"	N	1	0		,	W	to	C			"	N		,	"	W	11 Km	Yes Río Plátano Biosphere Reserve			
Utila <i>IB</i>	Jul- Oct	0	,	"	N	1	0	,	"	W	to	C	>	,	"	N		,	"	W		Yes National Marine Park and Wildife			



Honduras

																							Reserve
	Roatan <i>IB</i>	Jul- Oct	0	,	"	· I	N	0	-	"	W	to	0	,	"	N	0	,	,	"	W		Yes National Marine Park and Wildlife Reserve
	Guanaja <i>IB</i>	Jul- Oct	0			, ,	N	0		,,	w	to	0	,	"	N	0	١,			W		Yes Wildlife Reserve
	Plaplaya GAD	Mar -Oct	0	,	"		N	0	,	"	W	to	0	,	"	N	0	,		"	W	11 Km	Yes Río Plátano Biosphere Reserve
Cc	Brus Laguna <i>GAD</i>	Mar- Jul	0	,	,,	' 1	N	0	,	"	W	to	0	,	"	N	0	,		"	W	15 Km	
	Cayos Vivorillo s GAD	Jul- Oct	0	,		' I	N	0		"	W	to	0		,,	N	0	,	,	"	W	0.7 Ha	Yes Corral Banks
	Cayo Bobel <i>GAD</i>	Jul- Oct	0	,	,,	' 1	N	0	,	"	W	to	0	,	,,	N	0	,	,	"	W	1.69 Ha	Yes Corral Banks
	Cayo Sabana <i>GAD</i>	Jul- Oct	0	,		' I	N	0	,	"	W	to	0	,	"	N	0	,	,	"	W	0.7 Ha	Yes Corral Banks
	Cayo Port Royal o Tortuga <i>GAD</i>	Jul- Oct	0	,	,,	'	N	0	,	"	w	to	0	,	"	N	0	,		"	W	0.35 Ha	Yes Corral Banks
	Cayo Bogas <i>GAD</i>	Jul- Oct	0	,	"	· 1	N	0	,	"	W	to	0	,	"	N	0	,	,	"	W	1 Ha	Yes Corral Banks



Honduras

Annual Report 2011

Cayo Sur GAD	Jul- Oct	0	,		"	N	0	,	,	W	to	0	,	,,	N	0	,		.	W		Yes Corral Banks			
Tocamac ho <i>CO-GAD</i>	Jul- Oct	0			,,	N	0	,		W	to	0		,,	N	0	,		"	W	8 Km				
Batalla GAD	Jul- Oct	0	,		"	N	0	,		w	to	0	,		N	0	,	.,			4	Yes	RAMSAR Site		
Ibans GAD	Jul- Oct	0	,		"	N	0	,	=	W	to	0	,	"	N	0	,	,,	"	W	5 Km	Yes Río Plátano Biosphere Reserve			
Barra Caratasc a GAD	Jul- Oct	0	,		"	N	0		=	W	to	0	,	"	N	0			"		46 Km	Yes Wildlife Reserve			
Cocobila <i>GAD</i>	Jul- Oct	0	,		"	N	0	,	=	W	to	0	,	"	N	0	,	,,	"		3	Yes Río Plátano Biosphere Reserve			
Cauquira <i>GAD</i>	Jul- Oct	0	,		"	N	0	,		W	to	0	,	"	N	0	,	,,	"	W	15 Km				

HONDURAS

Caribbean

IB Bay Islands GAD Gracias a Dios

CO Colón ATL Atlántida

Pacific

CH Choluteca VA Valle



Honduras Annual Report 2011

Table 3: Important in-water sites for sea turtle conservation

- a. This table is intended to contain information for the priority in-water sites for each species. For marine habitats that have multiple species present, enter the specific site under the heading for the priority species at that site. Indicate whether or not there is in water occurrence and/or foraging sites for that species.
- b. Geographic location: Describe the in-water site in general, providing the name of the site and points of reference at sea, when available. If possible add the geographic location in Lat/Long coordinates.
- c. Declared protection area: Indicate if the area is declared as some type of protected area.
- d. Information from tagging program: Indicate if there have been any tagging activities at the in-water site. This includes flipper tagging, passive integrated transponder (PIT) tagging, and satellite telemetry programs. If possible, on a separate sheet, or as attached reference provide greater detail about the type of tagging efforts conducted. Also provide satellite telemetry maps or flipper tag recovery information if available.
- e. Tissue sampling: Indicate if there has been tissue sampling conducted at this site. This includes skin, blood, and other body tissues. On a separate sheet, or as attached references describe these tissue sampling programs in greater detail. For example, were samples collected for genetic, contaminant, and/or stable isotope studies?

Species		Description of geographic location	Declared Protection Area	Tagging Program	Tissue Sampling
	In water Occurrence				
Lo	Foraging Sites				
	In water Occurrence				
Lk	Foraging Sites				
	In water Occurrence				
Dc	Foraging Sites				
	In water Occurrence				
Ei	Foraging Sites				
	In water Occurrence				
Cm	Foraging Sites				
	In water Occurrence				
Cc	Foraging Sites				